

#### **TriMet Bike Plan**















**TriMet Board Briefing** 

May 25, 2016

Jeff Owen
Active Transportation
Planner
Planning & Policy
owenj@trimet.org
503-962-5854































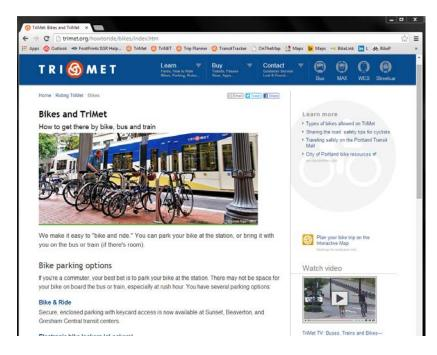


## **Active Transportation Program**

#### trimet.org/walk




#### trimet.org/bike





## **Active Transportation Program**

Pedestrian
Network Analysis
trimet.org/walk



Plan in progress

**TriMet Bike Plan** 

trimet.org/bike

Slated for July 2016



#### **Bike Plan Overview**

- <u>Funding</u>: Grant funded, through ODOT Transportation Growth Management (TGM) program
- <u>Timeframe</u>: 1 year: July 2015 June 2016
- Already completed: Many elements including: Existing Conditions, 2 rounds of Open Houses, Interactive Online Map, and Peer Agency Best Practices Review
- Next: May: Public feedback on the Draft Bike Plan, including 4 Open Houses in early May; posted online at trimet.org/bikeplan. Finalize in June and work towards implementation in July going forward.



## First Round Public Input: Oct 2015

- 4 traditional Open Houses in October 2015
- Over 1,000 invitation postcards left at 28 locations
- Online Map and Survey
  - 266 Map comments
  - 375 surveys completed









Check out extended bikeway to bulk Muttnormal Falls: cascadia high speed rail.com (note: bikeways) we need funding for this great bike corridor concept. It intesects with multple bus routes. Tilkus 11 here the No direct . was TOMAHAWK ISLAND Must walk last 10 Expo Center 6 though 845 terms North Portland Olive Tony For what PIKT CORNFOOT Mt Hood Ave DEKUM AINSW Parkrose/Sumner TO GOING 72 N Prescott St 17 Maywood Park SHAVER 22 Overlook Park bit rash LOVEJOY-ONS LIN Portlan GLISAN BB106E200 LER 1-89 20. A DIVISIONALE PED BUIDGE PLUEDITION ?? NEEN PEN/BIRET CONNECT

Map: Accessing TriMet by bike

Ideas

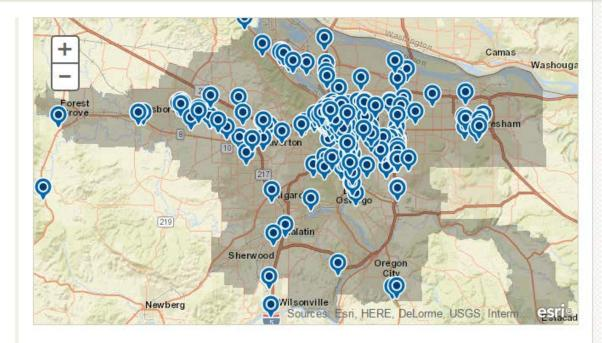
#### Where do you access TriMet by bike?

•

Views 2374 Interactions 1181 Closed

Select Language

Powered by Google Translate



Drop a pin and leave a comment! Zoom into your area of interest, and then left click with your mouse to drop a pin on the map and leave a comment: Where do you connect between a bike ride and your transit trip? Do you have a suggestion for adding bike parking? Do you know of a gap in the bike network to reach your stop or station that needs to be improved? Do you have a favorite route to get to your regular stop or station? Let us know!

266

Sort By: NEWEST OLDEST POPULAR



8

## **Public Input: Key Themes**

- No silver bullet Need a combination of solutions
- Some riders willing to park their bike; some not
- Mixed interest in bike parking: some want secure only, some want free and easy to use
- "Need a bike on both ends" still dominates
- Growth in folding bikes is slow
- Heavy interest in more capacity for rack on front of bus
- Interest in bike share is promising (public and private)
- Understanding of capacity constraints, such as on MAX



## **Key Personnel Interview Results**

#### Consultant Team interviewed:

- 10 key administrative staff in leadership positions
- 30 bus operator surveys from 3 bus garages

#### **Summary Results:**

- Mixed interest but also significant concerns around capacity and procedures
- Most happy to learn from other peer agencies
- Interest in <u>clarifying existing</u> polices/rules/regulations
- Interest in more <u>education</u> to riders with bikes



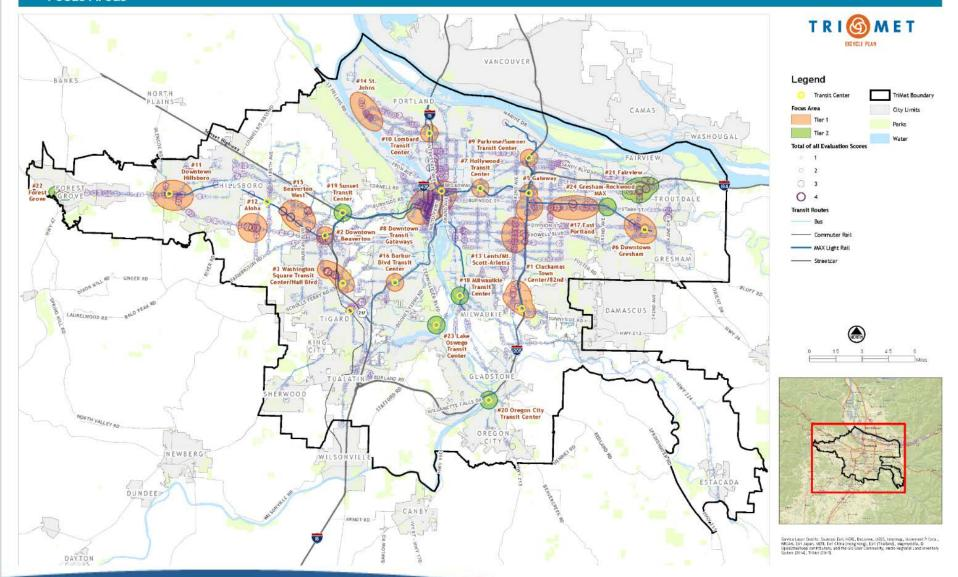
#### **Bike Plan Evaluation Process**

#### **Analysis Overview:**

- 1. Data/Quantitative: GIS based analysis with screening criteria for all stations/stops (essential destinations, network density, equity, ridership)
- 2. Qualitative: Public input and TriMet staff interviews
- 3. This led to development of Focus Areas:
  - Priority projects for accessing stations/stops
  - Priority projects for bike parking at stations/stops
- 4. Policy refinement opportunities
- 5. Key Recommendations



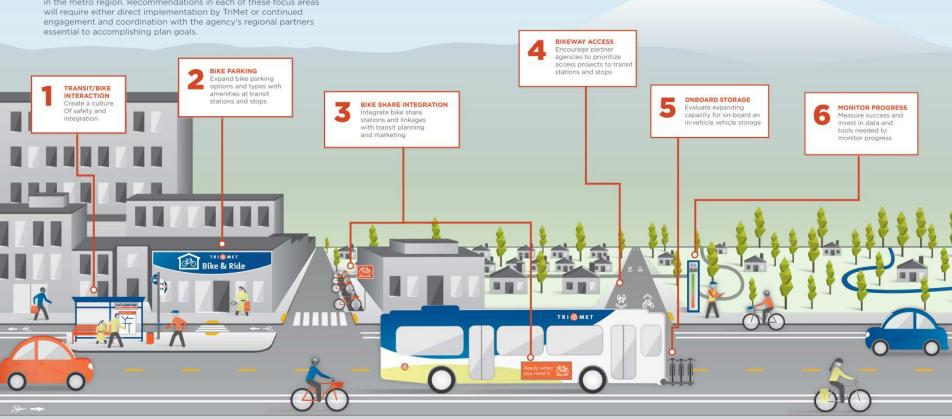
#### **Focus Areas**





# RECOMMENDED ACTIONS

Over the past few decades, TriMet has worked steadily to integrate bikes into the region's transit system. The TriMet Bike Plan aims to build on this track record of success by further enhancing the connection between bicycling and transit. The Bike Plan contains recommended policies, strategies, and programs in six main focus areas that address the key challenges facing bike-transit integration in the metro region. Recommendations in each of these focus areas will require either direct implementation by TriMet or continued engagement and coordination with the agency's regional partners essential to accomplishing plan goals.



### **Area 1: Transit/Bike Interaction**

Promote a culture of safety and integration related to bus/bike interactions



- Expand tools for safe interaction with buses and crossing the tracks
- Improve education and outreach materials
- Develop positive messaging for role of people who bike in reducing transit crowding



## **Area 2: Bike Parking**

Expand bike parking options and types with amenities at transit stations and stops



- Illustrate proper locking techniques
- Consider sponsorship or advertisements
- Target areas with underutilized parking
- Collect more feedback from users





## **Area 3: Bike Share Integration**

Integrate bike share stations and linkages with transit planning and marketing



- Physical locations near stations
- Increase marketing to transit
- Consider sponsor opportunities
- Increase way finding to stations
- Coordinate payment with Hop Fastpass
- Integrate bike share into transit screens



## **Area 4: Bikeway Access**

Coordinate with partner agencies regarding bicycle access to transit stops and stations

- Review partner capital projects for bike access to transit
- Update design criteria to reflect best practices
- Review design elements to determine any impacts to people biking





## **Area 5: Onboard Storage**

Evaluate expanding capacity for on-board transit vehicle storage

- Evaluate 3 position bike racks in place of existing 2
- Clarify existing policies for MAX
- Post additional information about bikes on MAX
- Explore real time app potential





#### **Area 6: Monitor Success**

Measure success and invest in the data and tools needed to monitor progress

- Establish baseline counts and summaries
- Collect pass-up information when racks are already full
- Conduct annual surveys
- Celebrate riders who bike, park, and then board w/o bike





## **Next Steps**

- May: Final Open Houses for the Draft Bike Plan
  - May 2<sup>nd</sup>: East County Health Center Gresham
  - May 3<sup>rd</sup>: PCC Willow Creek Beaverton/Hillsboro
  - May 4<sup>th</sup>: Oregon Rail Heritage Center SE Portland
  - May 5<sup>th</sup>: VeloCult Bike Shop- NE Portland with BTA
- June: Refine and finalize Bike Plan based on feedback
- July: Final TriMet Bike Plan for Board adoption
- August and after: Work towards recommendations, including with external partners for access projects





#### **TriMet Bike Plan**















**TriMet Board Briefing** 

May 25, 2016

Jeff Owen
Active Transportation
Planner
Planning & Policy
owenj@trimet.org
503-962-5854